

Policy & Research Division, Derbyshire County Council

Derbyshire

Area Type and Code County (E10000007)

Age structure

Total population	Total 16+ population
769,686	632,900

Table KS102EW

			Table	V2TUZE VV
Residents by age	Number	All as 9	% of total popul	ation
	of people	This Area	East Mids	England
0 to 4 years	41,545	5.4	6.0	6.3
5 to 7 years	24,628	3.2	3.3	3.4
8 to 9 years	15,821	2.1	2.1	2.2
10 to 14 years	44,957	5.8	5.8	5.8
15 years old	9,835	1.3	1.2	1.2
16 to 17 years	19,880	2.6	2.5	2.5
18 to 19 years	17,450	2.3	2.8	2.6
20 to 24 years	40,958	5.3	6.8	6.8
25 to 29 years	41,007	5.3	6.1	6.9
30 to 44 years	151,061	19.6	19.8	20.6
45 to 59 years	164,883	21.4	20.0	19.4
60 to 64 years	54,770	7.1	6.4	6.0
65 to 74 years	77,789	10.1	9.1	8.6
75 to 84 years	46,475	6.0	5.7	5.5
85 to 89 years	12,276	1.6	1.5	1.5
90 years and over	6,351	0.8	0.7	0.8

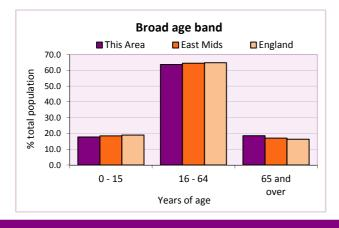
Average age
This Area
42
East Mids
40
England
39

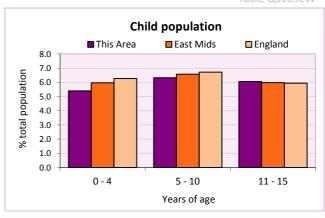
Table KS102EW

Stages of life

Population by age band	Number of	% of total population		
	people	This Area	East Mids	England
Pre-school (0 to 4 years)	41,545	5.4	6.0	6.3
Primary school (5 to 10 years)	48,645	6.3	6.6	6.7
Secondary school (11 to 15 years)	46,596	6.1	6.0	5.9
Working age (16 to 64 years)	490,009	63.7	64.5	64.8
Pensionable age (65 +)	142,891	18.6	17.1	16.3

Table QS103EW







Source: Adapted from data supplied by Office for National Statistics licensed under the Open Government Licence v1.0

Derbyshire

Area Type and Code County (E10000007)

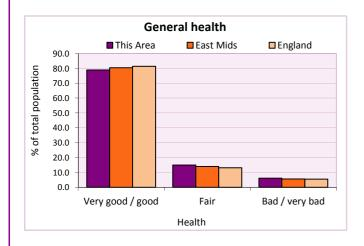
Health

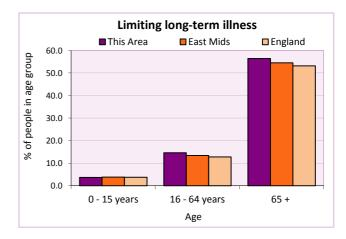
General health	Number of people			% of total population		
	Males	Females	All	This Area	East Mids	England
Very good / good	302,897	304,413	607,310	78.9	80.4	81.4
Fair	53,191	61,667	114,858	14.9	14.0	13.1
Bad / very bad	22,698	24,820	47,518	6.2	5.6	5.5

Table LC3206EW

Limiting long-term health problem or	Number of people			% of t	otal in age gro	up
disability	Males	Females	All	This Area	East Mids	England
0 - 15 years	3,146	1,876	5,022	3.7	3.8	3.7
16 - 64 years	35,234	36,193	71,427	14.6	13.4	12.7
65 +	34,221	46,363	80,584	56.4	54.5	53.1
All ages	72,601	84,432	157,033	20.4	18.6	17.6

Table LC3206EW





Carers

Provision of unpaid care	Number of people			All as % of total population		
	Males	Females	Total	This Area	East Mids	England
Hours spent caring (per week):						
- 1 to 19 hours	25,637	34,208	59,845	7.8	6.8	6.5
- 20 to 49 hours	4,927	6,797	11,724	1.5	1.4	1.4
- 50+ hours	8,889	12,176	21,065	2.7	2.5	2.4
All carers	39,453	53,181	92,634	12.0	10.8	10.2

Table LC3301EW

Provision of unpaid care by	Hours spent providing unpaid care			All carers	% of	total populatio	on
age	1-19	20-49	50 or more	All Carers	This Area	East Mids	England
0 to 24 years	4,395	723	536	5,654	0.7	0.8	0.8
25 to 64 years	45,185	8,150	12,191	65,526	8.5	7.6	7.2
65 years and over	10,265	2,851	8,338	21,454	2.8	2.4	2.2

Table LC3301EW



Derbyshire

Area Type and Code County (E10000007)

Single person households

Single person households	Number of	% of t	otal households	
	households	This Area	East Mids	England
Lone parent households	20,419	6.1	6.7	7.1
- of which is in employment	13,072	3.9	2.4	2.4
- of which is not in employment	7,347	1.7	1.8	1.8
Lone pensioner households	43,270	13.0	12.3	12.4

Table KS107EW

Marital status

Marital status	Number of	% (of total adults (16+	-)
	people	This Area	East Mids	England
Single	185,285	29.3	32.3	34.6
Married	319,364	50.5	48.5	46.6
Same-sex civil partnership	1,497	0.2	0.2	0.2
Separated	15,297	2.4	2.6	2.7
Divorced	62,418	9.9	9.3	9.0
Widowed/ surviving partner	49,039	7.7	7.2	6.9

Table KS103EW

Couples	Number of	% of total adults (16+) in households		
	people	This Area	East Mids	England
Living as a couple of which	396,254	63.4	60.9	57.8
- Married	312,054	50.0	48.1	45.7
- Cohabiting	79,682	12.8	12.1	11.2
 Registered same sex civil partnership or cohabiting same sex couple 	4,518	0.7	0.8	0.9

Table QS108EW

Religion

Religion	Number of	% of	total population	า	
	people	This Area	East Mids	England	
Christian	489,668	63.6	58.8	59.4	
Buddhist	1,530	0.2	0.3	0.5	
Hindu	1,377	0.2	2.0	1.5	
Jewish	363	0.0	0.1	0.5	
Muslim	2,210	0.3	3.1	5.0	
Sikh	2,316	0.3	1.0	0.8	
Other religions	2,905	0.4	0.4	0.4	
No religion	215,158	28.0	27.5	24.7	
Not stated	54,159	7.0	6.8	7.2	

Table KS209EW



Derbyshire

Area Type and Code County (E10000007)

Ethnicity

Ethnic group	Nun	e	% of total population			
	Male	Female	All	This Area	East Mids	England
White British	362,733	374,301	737,034	95.8	85.4	79.8
Black and Minority Ethnic (BME)	16,053	16,599	32,652	4.2	14.6	20.2
White Other	6,209	6,851	13,060	1.7	3.9	5.7
- Irish	1,551	1,603	3,154	0.4	0.6	1.0
 Gypsy or Irish Traveller 	163	148	311	0.0	0.1	0.1
- Other White	4,495	5,100	9,595	1.2	3.2	4.6
Mixed	3,698	3,421	7,119	0.9	1.9	2.3
- White & Black Caribbean	1,661	1,512	3,173	0.4	0.9	0.8
- White & Black African	325	353	678	0.1	0.2	0.3
- White & Asian	1,089	964	2,053	0.3	0.5	0.6
- Other Mixed	623	592	1,215	0.2	0.3	0.5
Asian or Asian British	4,159	4,636	8,795	1.1	6.5	7.8
- Indian	2,037	2,095	4,132	0.5	3.7	2.6
- Pakistani	544	435	979	0.1	1.1	2.1
- Bangladeshi	123	106	229	0.0	0.3	0.8
- Chinese	793	934	1,727	0.2	0.5	0.7
- Other Asian	662	1,066	1,728	0.2	0.8	1.5
Black or Black British	1,414	1,356	2,770	0.4	1.8	3.5
- Black Caribbean	619	534	1,153	0.1	0.6	1.1
- Black African	607	696	1,303	0.2	0.9	1.8
- Other Black	188	126	314	0.0	0.2	0.5
Arab	191	60	251	0.0	0.2	0.4
Other ethnic group	382	275	657	0.1	0.4	0.6

Table LC2101EW

Deprivation

Deprivation	Number of	% of total households		
	households	This Area	East Mids	England
Household not deprived in any dimension Household deprived in one dimension	144,558 104,149	43.5 31.3	42.8 32.4	42.5 32.7
Households deprived in two or more dimensions	83,930	25.2	24.8	24.8

Table QS119EW

Number of cars in household	Number of	Number of % of total hou		
	households	This Area	East Mids	England
No cars or vans in household	66,832	20.1	22.1	25.8
1 car or van in household	141,123	42.4	42.5	42.2
2 cars or vans in household	96,191	28.9	27.4	24.7
3 cars or vans in household	21,156	6.4	6.0	5.5
4 or more cars or vans in household	7,335	2.2	2.0	1.9

Table KS404EW





Derbyshire

Area Type and Code County (E10000007)

Deprivation cont.

Central heating provision in household	Number of	% of households with one usual resident		
	households	This Area	East Mids	England
No central heating	6,511	2.0	2.0	2.7
Has Central Heating of which	326,126	98.0	98.0	97.3
- Gas	279,211	83.9	80.1	78.8
- Electric including storage heaters	13,921	4.2	6.4	8.3
- Oil	8,512	2.6	4.6	3.8
- Solid fuel (wood, coal)	8,438	2.5	1.4	0.7
- Other and two types	16,044	4.8	5.5	5.7

Table QS415EW

Migration

Country of birth by year of arrival in the UK	Number of	% of	total residents	
	people	This Area	East Mids	England
From within the UK total	744,044	96.7	90.1	86.2
From outside the UK total	25,642	3.3	9.9	13.8
of which				
- Ireland	2,466	0.3	0.5	0.7
- Other EU country	7,025	0.9	2.6	3.0
- European (Non-EU country)	3,477	0.5	0.8	1.3
- African	3,513	0.5	1.9	2.4
- Middle East and Asia	6,115	0.8	3.4	4.8
- Americas and Caribbean	2,162	0.3	0.6	1.3
- Australasia and Antarctica	884	0.1	0.1	0.3

Table QS119EW

Length of residence in the UK	Number of	% of total residents			
	people	This Area	East Mids	England	
Less than 2 years	2,019	0.3	1.2	1.8	
2 years or more but less than 5 years	3,574	0.5	1.6	2.2	
5 years or more but less than 10 years	4,514	0.6	2.1	2.9	
10 years or more	15,535	2.0	4.9	7.0	
Born in the UK	744,044	96.7	90.1	86.2	

Table QS119EW

For an **explanation** of the various terms used in these tables, please see the accompanying **Glossary**.

There is also a **Summary** profile, and there are other extension profiles covering the following topics:-**Population**, **Economic Activity**, **Equalities**, **Health**, **Households and Housing**.

Profiles in Adobe Acrobat (pdf) format can be downloaded from the Derbyshire Observatory web site, which also provides interactive maps and charts - http://observatory.derbyshire.gov.uk

Please note that figures vary across the Census Profiles as different denominators are used. 2011 Census Table referenc numbers are provided beneath each individual table in the Census Profiles should you require further information.

Version: 3.0

