

Policy & Research Division, Derbyshire County Council

Amber Valley 010

Area type and code MSOA (E02004038)

Total households

Total population resident in households	Total number of households	Total number of families in households
7,670	3,154	2,426

A family is defined as a group of people who are either a:

- married, same-sex civil partnership, or cohabiting couple, with or without child(ren)
- lone parent with child(ren)
- married, same-sex civil partnership, or cohabiting couple with grandchild(ren) but with no children present from the intervening generation
- single grandparent with grandchild(ren) but no children present from the intervening generation

Children in couple families need not belong to both members of the couple.

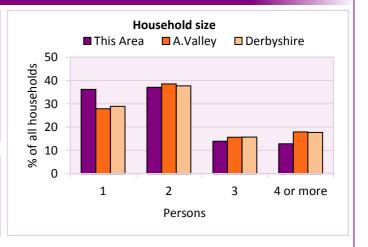
For single or couple grandparents with grandchildren present, the children of the grandparent(s) may also be present if they are not parents or grandparents of the youngest generation present.

Household size

Household size								
	Number of	of % of total households						
Persons	households	This Area	A.Valley D	erbyshire				
1	724	23.0	27.9	28.9				
2	1,207	38.3	38.6	37.7				
3	566	17.9	15.7	15.7				
4 or more	657	20.8	17.9	17.7				

Average household size								
	Number of	of Average Household Size						
Persons	households	This Area A.Valley Derbyshire						
7,670	3,154	2.4	2.3	2.3				





Household composition

Household composition	Number of	% (of total household	ds
	households	This Area	A.Valley	Derbyshire
One person households:	724	23.0	27.9	28.9
- Pensioner	305	9.7	12.8	13.0
- Other	419	13.3	15.1	15.9
One family households:	2,066	65.5	58.3	57.2
- All pensioner	337	10.7	9.6	9.6
- Married couple households	1,390	44.1	37.0	36.4
- Cohabiting couple households	339	10.7	11.7	11.2
Lone parent households:	272	8.6	9.2	9.5
- with at least 1 dependent child	170	5.4	5.8	6.2
- all children non-dependent	102	3.2	3.4	3.3
Other households	92	2.9	4.7	4.4

Table KS105EW



Amber Valley 010

Area type and code MSOA (E02004038)

Dependent children

Households with dependent children	Number of	% of to	tal households	5
	households	This Area	A.Valley	Derbyshire
Households with dependent children: All ages	1,039	32.9	27.5	27.6
Households with dependent children: Age 0-4	342	10.8	9.8	10.0
Households with dependent children and no adult in employment	56	1.8	3.4	3.4
Households with one person in household with long-term health problem or disability with dependent children	150	4.8	4.5	4.5

Table KS106EW

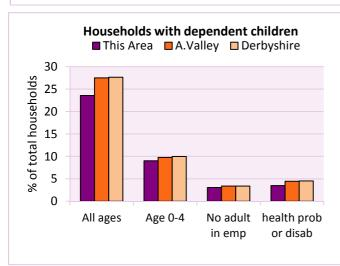
			TUDIC ROLUCEV
Number of	% of all families		
families	This Area	A.Valley	Derbyshire
474	19.5	18.1	18.5
564	23.2	20.3	20.7
33	1.4	1.2	1.3
162	6.7	8.1	8.6
	families 474 564 33	families This Area 474 19.5 564 23.2 33 1.4	families This Area A.Valley 474 19.5 18.1 564 23.2 20.3 33 1.4 1.2

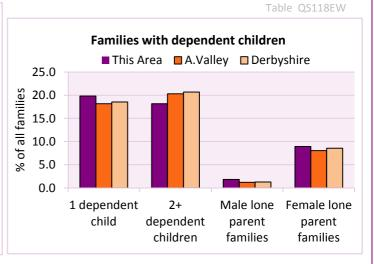
Table LC1114EW

Families with dependent children by	Number of	% of population 16+		
employment status	parents aged 16+	This Area	A.Valley	Derbyshire
Couple families with dependent children:				
- 1 adult in employment	306	5.0	4.9	4.8
- 2 adults in employment	1,352	21.9	15.6	15.7
- No adult in employment	28	0.5	1.2	1.2
Lone parent families with dependent children:				
- 1 adult in employment	148	2.4	2.1	2.3
- No adult in employment	47	0.8	1.3	1.3

Table LC1601EW

Total dependent children	Dependent children		
	This Area	A.Valley	Derbyshire
Total dependent children	1,755	24,842	157,571





DERBYSHIRE County Council Improving life for local people

Amber Valley 010

Area type and code MSOA (E02004038)

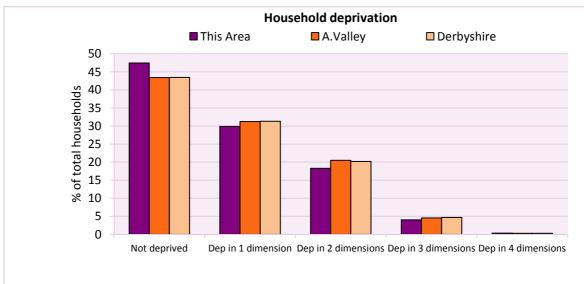
Deprivation

The Census measure of deprivation uses the following four dimensions:

Employment - Where any member of the household who is not a full-time student is either unemployed or long-term sick; **Education** - Where no member of the household has at least a level 2 qualification, and no member of the household aged 16-18 is a full-time student; **Health and disability** - If any member of the household has 'bad or very bad' general health or has a long term health problem; and **Housing** - The household's accommodation is ether overcrowded (with an occupancy rating -1 or less), is in a shared dwelling, or has no central heating. A household is classified as being deprived in one to four of of these dimensions in any combination.

Household deprivation	Number of	% of total households		ls
(Census classification)	households	This Area	A.Valley	Derbyshire
Not deprived in any dimension	1,659	52.6	43.4	43.5
Deprived in one dimension	971	30.8	31.2	31.3
Deprived in 2 dimensions	455	14.4	20.5	20.2
Deprived in 3 dimensions	62	2.0	4.6	4.7
Deprived in 4 dimensions	7	0.2	0.3	0.3

Table QS119EW



Car availablity

Car availablity	Number of	% of to	otal households	
Number of cars or vans in household	households	This Area	A.Valley	Derbyshire
0	367	11.6	19.2	20.1
1	1,352	42.9	42.2	42.4
2	1,144	36.3	29.5	28.9
3	236	7.5	6.8	6.4
4+	55	1.7	2.3	2.2
Total number of cars or vans	Number of	Average numb	er of cars per ho	usehold
	cars/vans	This Area	A.Valley	Derbyshire
	4,582	1.5	1.3	1.3

Table KS404EW

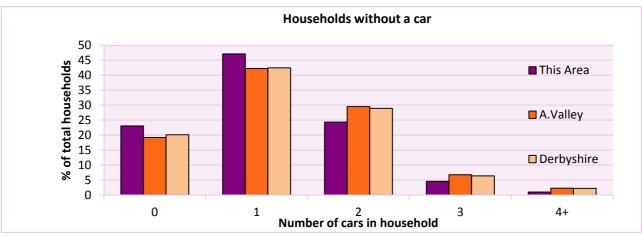


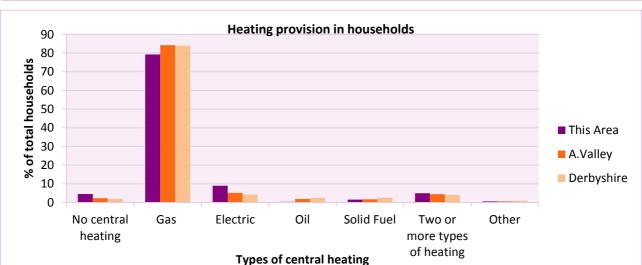
Amber Valley 010

Area type and code MSOA (E02004038)

Central heating provision in household	Number of	% of households with one usual residen		l resident
	households	This Area	A.Valley	Derbyshire
No central heating	61	1.9	2.2	2.0
Has Central Heating of which	3,093	98.1	97.8	98.0
- Gas	2,823	89.5	84.2	83.9
- Electric including storage heaters	134	4.2	5.1	4.2
- Oil	1	0.0	1.8	2.6
- Solid fuel (wood, coal)	15	0.5	1.7	2.5
- Other and more than one type of heating	120	3.8	4.9	4.8

Table QS415EW





For an explanation of the various terms used in these tables, please see the accompanying Glossary.

There is also a Summary profile, and there are other extension profiles covering the following topics:-Population, Economic Activity, Equalities, Health, Households and Housing.

Profiles in Adobe Acrobat (pdf) format can be downloaded from the Derbyshire Observatory web site, which also provides interactive maps and charts - http://observatory.derbyshire.gov.uk

Version: 2.0



