

Policy & Research Division, Derbyshire County Council

Matlock

Area type and code Electoral Division (ED_D05)

Total households

Total population resident in households	Total number of households	Total number of families in households
10,623	4,791	3,227

A family is defined as a group of people who are either a:

- married, same-sex civil partnership, or cohabiting couple, with or without child(ren)
- lone parent with child(ren)
- married, same-sex civil partnership, or cohabiting couple with grandchild(ren) but with no children present from the intervening generation
- single grandparent with grandchild(ren) but no children present from the intervening generation

Children in couple families need not belong to both members of the couple.

For single or couple grandparents with grandchildren present, the children of the grandparent(s) may also be present if they are not parents or grandparents of the youngest generation present.

Household size

Household	l size			
	Number of	% of to	otal househo	lds
Persons	households	This Area	D. Dales	Derbyshire
1	1,476	30.8	28.9	28.9
2	1,844	38.5	40.0	37.7
3	698	14.6	13.6	15.7
4 or more	773	16.1	17.5	17.7

Average h	Average household size							
	Number of	per of Average Household Size						
Persons	households	This Area	D. Dales	Derbyshire				
10,623	4,791	2.2	2.3	2.3				

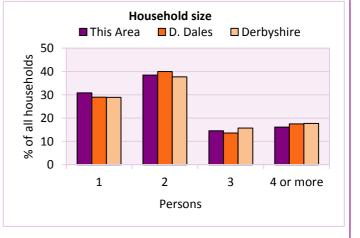


Table KS403EW

Household composition

Household composition	Number of	9	% of total households	
	households	This Area	D. Dales	Derbyshire
One person households:	1,476	30.8	28.9	28.9
- Pensioner	729	15.2	15.1	13.0
- Other	747	15.6	13.8	15.9
One family households:	2,685	56.0	59.4	57.2
- All pensioner	469	9.8	11.8	9.6
- Married couple households	1,735	36.2	38.7	36.4
- Cohabiting couple households	481	10.0	8.9	11.2
Lone parent households:	406	8.5	7.4	9.5
- with at least 1 dependent child	259	5.4	4.5	6.2
- all children non-dependent	147	3.1	2.9	3.3
Other households	224	4.7	4.2	4.4

Table KS105EW



Matlock

Area type and code Electoral Division (ED_D05)

Dependent children

Households with dependent children	Number of	% of t	otal households	
	households	This Area	D. Dales	Derbyshire
Households with dependent children: All ages	1,180	24.6	24.9	27.6
Households with dependent children: Age 0-4	389	8.1	7.9	10.0
Households with dependent children and no adult in employment	120	2.5	1.8	3.4
Households with one person in household with long-term health problem or disability with dependent children	197	4.1	3.7	4.5

Table KS106EW

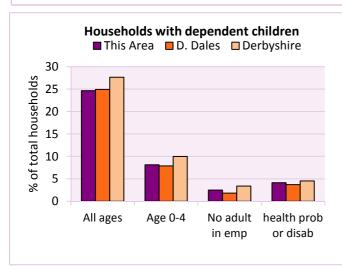
Families with dependent children	Number of families	% c	of all families	
	Number of families	This Area	D. Dales	Derbyshire
Families with 1 dependent child	540	16.7	15.0	18.5
Families with 2 or more dependent children	628	19.5	20.5	20.7
Male lone parent families	43	1.3	1.1	1.3
Female lone parent families	239	7.4	5.9	8.6

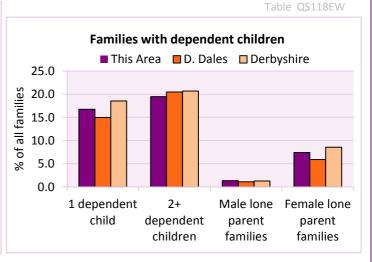
Table LC1114EW

Families with dependent children by employment	Number of parents	% of population 16+		
status	aged 16+	This Area	D. Dales	Derbyshire
Couple families with dependent children:				
- 1 adult in employment	320	3.6	4.1	4.8
- 2 adults in employment	1,360	15.1	15.8	15.7
- No adult in employment	92	1.0	0.7	1.2
Lone parent families with dependent children:				
- 1 adult in employment	195	2.2	1.8	2.3
- No adult in employment	85	0.9	0.7	1.3

Table LC1601EW

Total dependent children	Dependent children		
	This Area	D. Dales	Derbyshire
Total dependent children	2,043	13,607	157,571





Source: Adapted from data supplied by Office for National Statistics
licensed under the Open Government Licence v1.0

Enquiries: (01629) 538256 or email: research@derbyshire.gov.uk

Improving life for local people

Matlock

Area type and code Electoral Division (ED_D05)

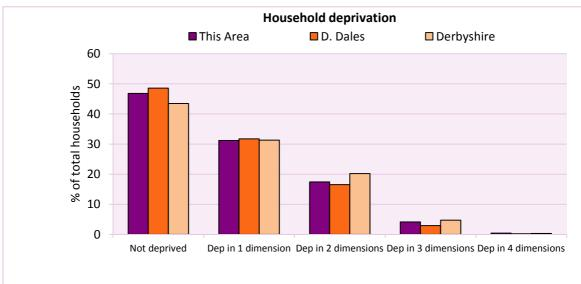
Deprivation

The Census measure of deprivation uses the following four dimensions:

Employment - Where any member of the household who is not a full-time student is either unemployed or long-term sick; **Education** - Where no member of the household has at least a level 2 qualification, and no member of the household aged 16-18 is a full-time student; **Health and disability** - If any member of the household has 'bad or very bad' general health or has a long term health problem; and **Housing** - The household's accommodation is ether overcrowded (with an occupancy rating -1 or less), is in a shared dwelling, or has no central heating. A household is classified as being deprived in one to four of of these dimensions in any combination.

Household deprivation	Number of	% of total households		
(Census classification)	households	This Area	D. Dales	Derbyshire
Not deprived in any dimension	2,244	46.8	48.6	43.5
Deprived in one dimension	1,494	31.2	31.7	31.3
Deprived in 2 dimensions	834	17.4	16.5	20.2
Deprived in 3 dimensions	198	4.1	2.9	4.7
Deprived in 4 dimensions	21	0.4	0.2	0.3

Table QS119EW



Car availablity

Car availablity	Number of	% of total households		
Number of cars or vans in household	households	This Area	D. Dales	Derbyshire
0	955	19.9	14.8	20.1
1	2,010	42.0	40.3	42.4
2	1,421	29.7	33.3	28.9
3	293	6.1	8.2	6.4
4+	112	2.3	3.5	2.2
Total number of cars or vans	Number of	Average number of cars per household		ousehold
	cars/vans	This Area	D. Dales	Derbyshire
	6,244	1.3	1.5	1.3

Table KS404EW

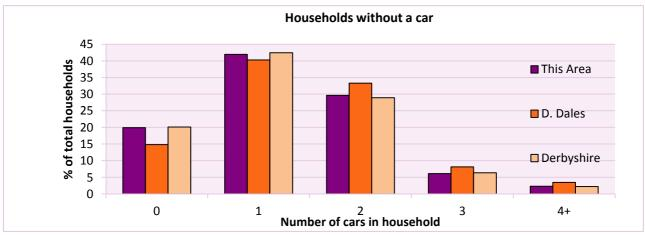


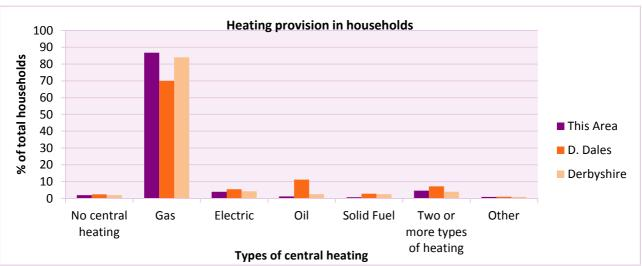
Matlock

Area type and code Electoral Division (ED_D05)

Central heating provision in household	Number of	% of household:	s with one usual	resident
	households	This Area	D. Dales	Derbyshire
No central heating	91	1.9	2.4	2.0
Has Central Heating of which	4,700	98.1	97.6	98.0
- Gas	4,154	86.7	70.0	83.9
 Electric including storage heaters 	191	4.0	5.5	4.2
- Oil	56	1.2	11.2	2.6
- Solid fuel (wood, coal)	34	0.7	2.8	2.5
- Other and more than one type of heating	265	5.5	8.1	4.8

Table QS415EW





For an **explanation** of the various terms used in these tables, please see the accompanying **Glossary**.

There is also a Summary profile, and there are other extension profiles covering the following topics:-Population, Economic Activity, Equalities, Health, Households and Housing.

Profiles in Adobe Acrobat (pdf) format can be downloaded from the Derbyshire Observatory web site, which also provides interactive maps and charts - http://observatory.derbyshire.gov.uk

Version: 2.0



