Policy & Research Division, Derbyshire County Council

Whitfield

Area type and code Ward (E05003416)

Total households

Total population resident in households	Total number of households	Total number of families in households
2,199	1,044	627

A family is defined as a group of people who are either a:

• married, same-sex civil partnership, or cohabiting couple, with or without child(ren)

lone parent with child(ren)

• married, same-sex civil partnership, or cohabiting couple with grandchild(ren) but with no children present from the intervening generation

• single grandparent with grandchild(ren) but no children present from the intervening generation

Average Household Size

High Peak

2.3

Children in couple families need not belong to both members of the couple.

For single or couple grandparents with grandchildren present, the children of the grandparent(s) may also be present if they are not parents or grandparents of the youngest generation present.

Household size

Household	size				
	Number of	% of total households			
Persons	households	This Area	High Peak	Derbyshire	
1	393	37.6	29.2	28.9	
2	358	34.3	36.6	37.7	
3	139	13.3	15.5	15.7	
4 or more	154	14.8	18.7	17.7	
			Table	LC4404FW	

This Area

2.1

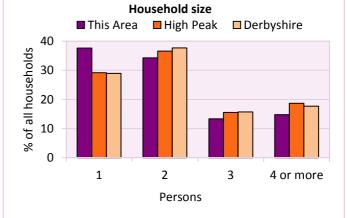


Table KS403EW

Derbyshire

2.3

Household composition

Average household size

2,199

Persons

Number of

households

1,044

Household composition	Number of	% of total households		
	households	This Area	High Peak	Derbyshire
One person households:	393	37.6	29.2	28.9
- Pensioner	160	15.3	12.7	13.0
- Other	233	22.3	16.4	15.9
One family households:	468	44.8	56.3	57.2
- All pensioner	63	6.0	8.6	9.6
- Married couple households	254	24.3	36.4	36.4
- Cohabiting couple households	151	14.5	11.2	11.2
Lone parent households:	129	12.4	9.9	9.5
 with at least 1 dependent child 	81	7.8	6.4	6.2
- all children non-dependent	48	4.6	3.4	3.3
Other households	54	5.2	4.7	4.4

Table KS105EW

Page



Source: Adapted from data supplied by Office for National Statistics licensed under the Open Government Licence v1.0

Enquiries: (01629) 538256 or email: research@derbyshire.gov.uk

Whitfield

Dependent children

	Number of	% of total households		
	households	This Area	High Peak	Derbyshire
Households with dependent children: All ages	264	25.3	28.4	27.6
Households with dependent children: Age 0-4	122	11.7	10.2	10.0
Households with dependent children and no adult in employment	59	5.7	2.9	3.4
Households with one person in household with long-term health problem or disability with dependent children	44	4.2	4.4	4.5

Table KS106EW Families with dependent children % of all families Number of families This Area **High Peak** Derbyshire Families with 1 dependent child 130 20.7 18.8 18.5 Families with 2 or more dependent children 130 20.7 21.9 20.7 Male lone parent families 11 1.8 1.4 1.3 78 Female lone parent families 12.4 8.8 8.6

			Tabl	e LC1114EW
Families with dependent children by employment	Number of parents	% of population 16+		
status	aged 16+	This Area	High Peak	Derbyshire
Couple families with dependent children:				
- 1 adult in employment	66	1.2	4.5	4.8
- 2 adults in employment	240	4.5	16.8	15.7
- No adult in employment	36	0.7	0.8	1.2
Lone parent families with dependent children:				
- 1 adult in employment	45	0.9	2.5	2.3
- No adult in employment	44	0.8	1.2	1.3
			Tal	ole LC1601EW

Total dependent children	Dependent children		
	This Area	High Peak	Derbyshire
Total dependent children	442	19,089	157,571

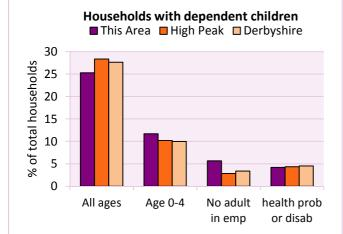
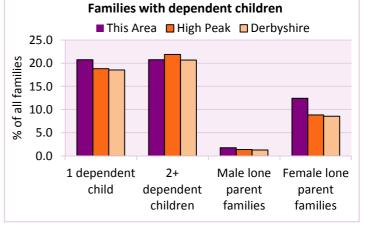


Table QS118EW

Area type and code

Ward (E05003416)



Page 2

Source: Adapted from data supplied by Office for National Statistics licensed under the Open Government Licence v1.0

DERBYSHIRE County Counci Improving life for local people

Enquiries: (01629) 538256 or email: research@derbyshire.gov.uk

Whitfield

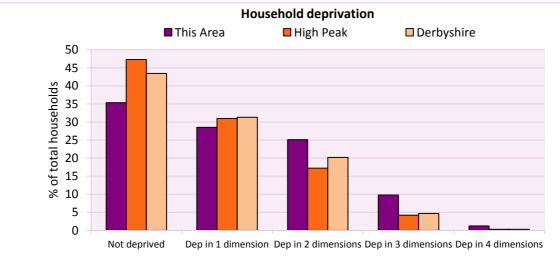
Area type and code Ward (E05003416)

Deprivation

The Census measure of deprivation uses the following four dimensions:

Employment - Where any member of the household who is not a full-time student is either unemployed or long-term sick; **Education** - Where no member of the household has at least a level 2 qualification, and no member of the household aged 16-18 is a full-time student; **Health and disability** - If any member of the household has 'bad or very bad' general health or has a long term health problem; and **Housing** - The household's accommodation is ether overcrowded (with an occupancy rating -1 or less), is in a shared dwelling, or has no central heating. A household is classified as being deprived in one to four of of these dimensions in any combination.

Household deprivation	Number of	%	6 of total households	
(Census classification)	households	This Area	High Peak	Derbyshire
Not deprived in any dimension	369	35.3	47.3	43.5
Deprived in one dimension	298	28.5	31.0	31.3
Deprived in 2 dimensions	262	25.1	17.2	20.2
Deprived in 3 dimensions	102	9.8	4.2	4.7
Deprived in 4 dimensions	13	1.2	0.3	0.3



Car availablity

Car availablity	Number of	% of	total households	
Number of cars or vans in household	households	This Area	High Peak	Derbyshire
0	415	39.8	19.6	20.1
1	417	39.9	43.5	42.4
2	174	16.7	28.7	28.9
3	30	2.9	6.1	6.4
4+	8	0.8	2.1	2.2
Total number of cars or vans	Number of	Average number of cars per household		sehold
	cars/vans	This Area	High Peak	Derbyshire
	888	0.9	1.3	1.3

Table KS404EW



Source: Adapted from data supplied by Office for National Statistics licensed under the Open Government Licence v1.0

Page 3

Enquiries: (01629) 538256 or email: research@derbyshire.gov.uk

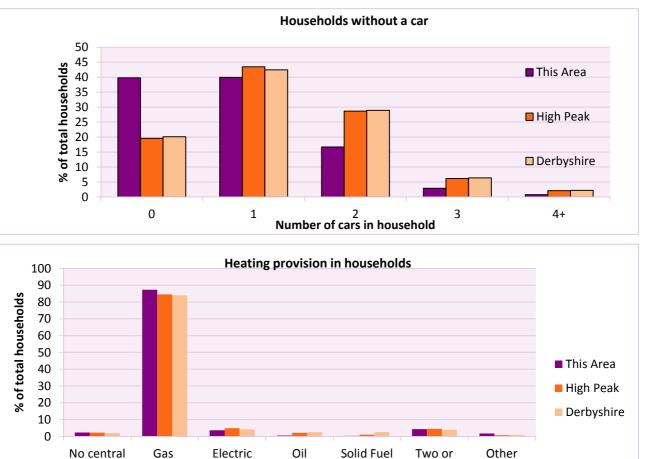
Table QS119EW

Whitfield

Area type and code Ward (E05003416)

Central heating provision in household	Number of	% of households with one usual resident		
	households	This Area	High Peak	Derbyshire
No central heating	24	2.3	2.3	2.0
Has Central Heating of which	1,020	97.7	97.7	98.0
- Gas	911	87.3	84.5	83.9
 Electric including storage heaters 	38	3.6	4.9	4.2
- Oil	5	0.5	2.2	2.6
- Solid fuel (wood, coal)	3	0.3	1.0	2.5
- Other and more than one type of heating	63	6.0	5.3	4.8

Table QS415EW



For an **explanation** of the various terms used in these tables, please see the accompanying **Glossary**.

Types of central heating

There is also a **Summary** profile, and there are other extension profiles covering the following topics:-**Population**, **Economic Activity**, **Equalities**, **Health**, **Households and Housing**.

Profiles in Adobe Acrobat (pdf) format can be downloaded from the Derbyshire Observatory web site, which also provides interactive maps and charts - http://observatory.derbyshire.gov.uk

more types of heating

Version: 2.0



heating

Source: Adapted from data supplied by Office for National Statistics licensed under the Open Government Licence v1.0

DERBYSHIRE County Council Improving life for local people

Enquiries: (01629) 538256 or email: research@derbyshire.gov.uk